
It Cool To Learn About Countries: The Ultimate Guide to Geography

Learning about countries is cool! It's a great way to learn about different cultures, histories, and geographies. Plus, it can help you become a more well-rounded and informed person.

This book is the ultimate guide to geography. It covers everything you need to know about the world's countries, from their history and culture to their geography and economy.



It's Cool to Learn About Countries: Nigeria (Explorer Library: Social Studies Explorer) by Dana Meachen Rau

Language: English
File size: 36754 KB
Print length: 48 pages



With this book, you'll learn about:

- The different continents and oceans
- The world's major mountain ranges and rivers
- The different climate zones
- The world's major religions
- The history of the world's countries

- The culture of the world's countries
- The economy of the world's countries

This book is perfect for students, teachers, travelers, and anyone else who wants to learn more about the world.

So what are you waiting for? Start learning about countries today!

Table of Contents

- Chapter 1: The Continents and Oceans
- Chapter 2: The World's Major Mountain Ranges and Rivers
- Chapter 3: The Different Climate Zones
- Chapter 4: The World's Major Religions
- Chapter 5: The History of the World's Countries
- Chapter 6: The Culture of the World's Countries
- Chapter 7: The Economy of the World's Countries

Chapter 1: The Continents and Oceans

The world is divided into seven continents: Africa, Antarctica, Asia, Australia, Europe, North America, and South America. These continents are surrounded by five oceans: the Atlantic Ocean, the Pacific Ocean, the Indian Ocean, the Arctic Ocean, and the Southern Ocean.

Each continent has its own unique geography. Africa is home to the Sahara Desert, the world's largest desert. Antarctica is the coldest continent on

Earth, and it is covered in ice. Asia is the largest continent on Earth, and it is home to some of the world's highest mountains, including Mount Everest.

Australia is the smallest continent on Earth, and it is home to the Great Barrier Reef, the world's largest coral reef. Europe is a peninsula that is located between the Atlantic Ocean and the Mediterranean Sea. North America is home to the Rocky Mountains, the Great Lakes, and the Grand Canyon.

South America is home to the Our Book Library rainforest, the world's largest rainforest. The oceans cover about 71% of the Earth's surface. The Pacific Ocean is the largest ocean, and it is home to some of the world's deepest trenches, including the Mariana Trench.

The Atlantic Ocean is the second largest ocean, and it is home to the Gulf Stream, a warm current that flows from the Gulf of Mexico to the North Atlantic Ocean.

The Indian Ocean is the third largest ocean, and it is home to the monsoon winds, which blow from the Indian Ocean to the Asian continent.

The Arctic Ocean is the smallest ocean, and it is located around the North Pole. The Southern Ocean is the newest ocean, and it is located around the South Pole.

Chapter 2: The World's Major Mountain Ranges and Rivers

The world's major mountain ranges include the Himalayas, the Andes, the Alps, the Rocky Mountains, and the Ural Mountains. These mountain

ranges are home to some of the world's highest peaks, including Mount Everest, which is the highest mountain in the world.

The world's major rivers include the Nile River, the Our Book Library River, the Mississippi River, the Yangtze River, and the Ganges River. These rivers are important sources of water for people and animals around the world.

The Nile River is the longest river in the world, and it flows through Egypt and Sudan. The Our Book Library River is the second longest river in the world, and it flows through Brazil, Peru, and Colombia.

The Mississippi River is the third longest river in the world, and it flows through the United States. The Yangtze River is the fourth longest river in the world, and it flows through China.


The Ganges River is the fifth longest river in the world, and it flows through India and Bangladesh.

Chapter 3: The Different Climate Zones

The world's different climate zones are determined by factors such as latitude, altitude, and distance from the ocean. There are five main climate zones: tropical, temperate, dry, polar, and highland.

Tropical climate zones are located near the equator, and they are characterized by warm temperatures and high humidity. Temperate climate zones are located between the tropical and polar climate zones, and they experience moderate temperatures and precipitation.

Dry climate zones are located in the interiors of continents, and they are characterized by low levels of precipitation. Polar climate zones are located near the North and South Poles, and they are characterized by cold temperatures and low levels of precipitation.



It's Cool to Learn About Countries: Nigeria (Explorer

Library: Social Studies Explorer) by Dana Meachen Rau

★ ★ ★ ★ ★ 4.9 out of 5


Language: English
File size: 36754 KB
Print length: 48 pages





Veteran Investment Advisor Reflects On Money

Unlocking Financial Wisdom Through Experience and Expertise Money. It's a ubiquitous yet often enigmatic force that shapes our lives in profound ways....



Unlock the Secrets of Value Investing with "University of Berkshire Hathaway"

In the realm of investing, there stands an institution that has consistently outperformed the market and inspired generations of investors: Berkshire Hathaway. Led by the...